Tab A, No. 9



Atlantic Highly Migratory Species Management

Draft Amendment 6 to the 2006 Consolidated Highly Migratory Species Fishery Management Plan

February 2015

Outline

- Introduction
- SEDAR 34 Stock Assessment
 - Atlantic sharpnose and bonnethead sharks
- Range of Alternatives
 - Permit stacking
 - Commercial shark retention limits
 - Regional and sub-regional quotas in Atlantic and Gulf of Mexico (GOM)
 - Commercial vessel upgrading restrictions
- > Timeline



Current Issues Facing the Atlantic Shark Fisheries

- Commercial landings that exceed the quotas
- Declining numbers of fishing permits since limited access was implemented
- Increasing complexity of regulations
- Derby fishing conditions due to small quotas and short seasons
- Increasing numbers of regulatory discards
- Declining market prices





Objectives

- Continuing to rebuild overfished shark stocks
- Preventing overfishing of shark stocks
- Increasing the efficiency in the Large Coastal Shark (LCS) and Small Coastal Shark (SCS) fisheries
- Maintaining or increasing equity across all shark fishermen and regions
- Promoting economic viability for the shark fishery participants
- Obtaining optimum yield from the LCS and SCS fisheries
- Maintaining or increasing management flexibility for the shark fisheries
- Decreasing dead discards of sharks



SEDAR 34 Stock Assessment: Small Coastal Sharks



Species	SEDAR 13 (2007)	SEDAR 34 (2013)
Bonnethead Shark	Not overfished and no overfishing occurring	Atlantic: Unknown
		Gulf of Mexico: Unknown
Atlantic Sharpnose Shark	Not overfished and no overfishing occurring	Atlantic: Not overfished and no overfishing occurring
		Gulf of Mexico: Not overfished and no overfishing occurring

Based on the results of SEDAR 34, NMFS is proposing SCS TACs and modifying the commercial non-blacknose SCS quotas



Alternative A - Permit Stacking

Alternative B - Commercial Shark Retention Limits

Atlantic and Gulf of Mexico Regional and Sub-Regional Quotas

Alternative C - Atlantic Regions, Quotas, and Linkages

Alternative D - Gulf Regions, Quotas, and Linkages



Alternative A - Permit Stacking

➤ <u>Alternative A1: No Action – Do not implement permit</u> <u>stacking – Preferred Alternative</u>

➤ Alternative A2: Implement permit stacking for directed limited access permit holders where 2 permits would allow the permit holder to harvest a maximum of 2 retention limits per trip

≥ 2 directed permits per



≥ 3 directed permits per 🤶



108



Alternative A - Permit Stacking

Alternative B - Commercial Shark Retention Limits

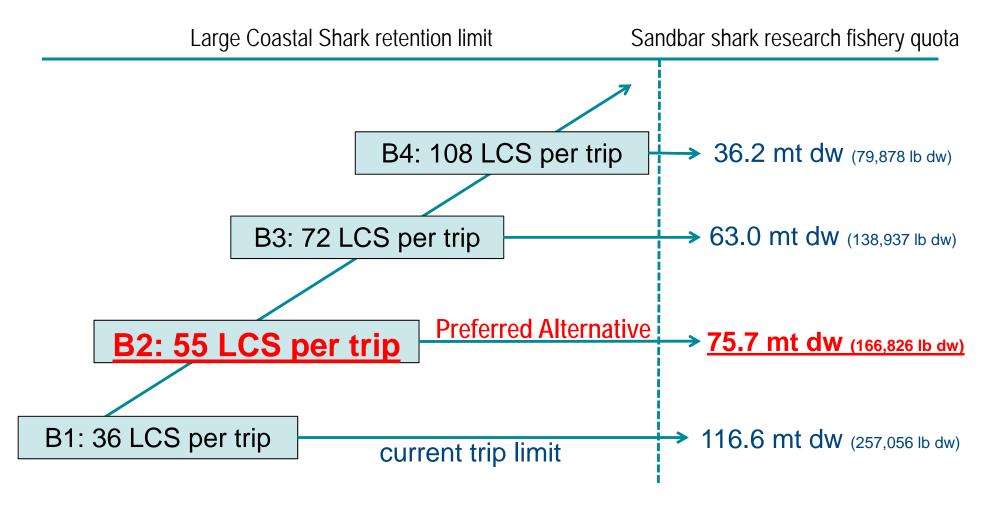
Atlantic and Gulf of Mexico Regional and Sub-Regional Quotas

Alternative C - Atlantic Regions, Quotas, and Linkages

Alternative D - Gulf Regions, Quotas, and Linkages



Alternative B - Commercial Shark Retention Limits



The Large Coastal Shark retention limit is increased by utilizing an unused portion of the sandbar shark research fishery quota



Alternative A - Permit Stacking

Alternative B - Commercial Shark Retention Limits

Atlantic and Gulf of Mexico Regional and Sub-Regional Quotas

Alternative C - Atlantic Regions, Quotas, and Linkages

Alternative D - Gulf Regions, Quotas, and Linkages



Atlantic and Gulf of Mexico Regional and Sub-regional Quotas

Objective and Rationale

- ➤ Commenters have requested different shark season opening dates based on sub-regional differences in the shark fisheries.
- Comments raised on Predraft:
 - ➤ Sub-regional quotas could account for regional differences by allowing for different season opening dates.
 - ➤ There is a potential for unequal distribution of sub-regional quotas if historical landings are used.
 - ➤ The location of the split between the sub-regions would impact potential quotas.
 - > There needs to be flexibility to move quotas between sub-regions.
- ➤ Based on these comments, we considered a number of options in the Atlantic and Gulf of Mexico regions.



Alternative A - Permit Stacking

Alternative B - Commercial Shark Retention Limits

Atlantic and Gulf of Mexico Regional and Sub-Regional Quotas

Alternative C - Atlantic Regions, Quotas, and Linkages

Alternative D - Gulf Regions, Quotas, and Linkages

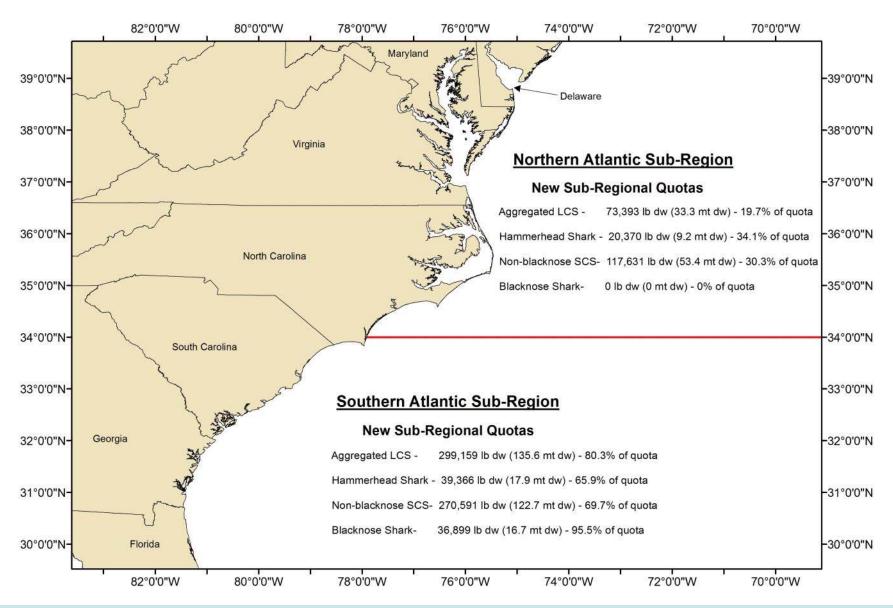


Alternative C - Atlantic Sub-regional Quotas and Quota Linkages

- Establishing sub-regional quotas in the Atlantic region
 - ➤ NMFS considered breaks for sub-regional quotas at the 33° and 34° lines (only showing proposed line)
 - ➤ Landing history used:
 - ➤ Aggregated LCS and Hammerhead 2008-2013
 - ➤ Non-blacknose SCS and blacknose 2011-2012
- Modifying the quota linkages in the Atlantic sub-regions
- Prohibiting the harvest of blacknose sharks in the Atlantic region or one of the Atlantic sub-regions



Proposed Atlantic Regional and Sub-Regional Quotas





Atlantic SCS TAC and non-blacknose SCS Quotas

- Current Atlantic non-blacknose SCS base quota = 176.1 mt dw (388,22 lb dw)
- ➤ We are proposing the following TAC and commercial quota options, based on the 2013 assessment results:

Alternative C5: TAC = 353.2 mt dw

Decrease current commercial base quota to 128 mt dw

(282,238 lb dw)

Alternative C6: TAC = 401.3 mt dw

Preferred Alternative commercial base quota of 176.1 mt dw (388,222 lb dw)

Alternative C7: TAC = 489.3 mt dw ← → Increase the current commercial base quota to <u>264.1 mt dw</u> (582,333 lb dw)



Alternative A - Permit Stacking

Alternative B - Commercial Shark Retention Limits

Atlantic and Gulf of Mexico Regional and Sub-Regional Quotas

Alternative C - Atlantic Regions, Quotas, and Linkages

<u>Alternative D – Gulf Regions, Quotas, and Linkages</u>

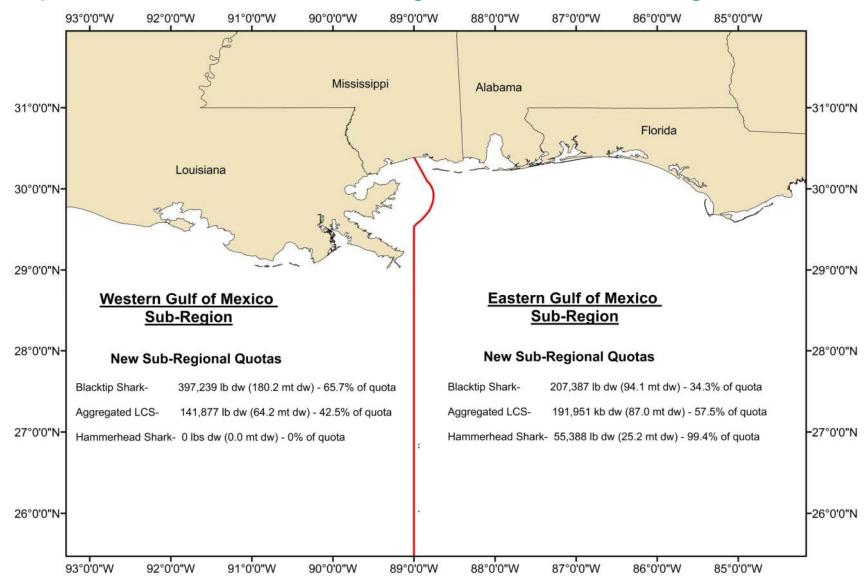


Alternative D - GOM Regional and Subregional Quotas and Linkages

- Implementing sub-regional quotas in the GOM region
 - ➤ NMFS considered breaks for sub-regional quotas at the 88° and 89° lines (only showing proposed line)
 - ➤ Landing history used:
 - ➤ Blacktip, Aggregated LCS, and Hammerhead 2008-2013
- >Adjusting the quota linkages in the GOM region
- Prohibiting the harvest of hammerhead sharks in the Gulf of Mexico region or one of the Gulf of Mexico subregions



Proposed Gulf of Mexico Regional and Sub-Regional Quotas





GOM SCS TAC and Non-Blacknose SCS Quotas

- Current GOM non-blacknose SCS base quota = 45.5 mt dw (100,317 lb dw)
- ➤ We are proposing the following TAC and commercial quota options, based on the 2013 assessment results:

Alternative D5: TAC = 931.9 mt dw ←→→ Maintain the current commercial base quota of 45.5 mt dw (100,317 lb dw)

Alternative D6: TAC = 954.7 mt dw
Preferred Alternative commercial base quota to the 2014 adjusted annual quota of 68.3 mt dw (150,476 lb dw)

Alternative D7: TAC = 1,064.9 mt dw ←→Increase the current commercial base quota to 178.5 mt dw (393,566 lb dw)

> This TAC/Quota would be for the entire GOM, not split by sub-regions



Alternative A - Permit Stacking

Alternative B - Commercial Shark Retention Limits

Atlantic and Gulf of Mexico Regional and Sub-Regional Quotas

Alternative C - Atlantic Regions, Quotas, and Linkages

Alternative D - Gulf Regions, Quotas, and Linkages

Handling Sub-Regional Annual Quota Adjustments



- ➤ The current upgrading restrictions for shark limited access permits (LAP) are:
 - ➤ Increases cannot exceed 20 percent of the horsepower of the permit's baseline vessel
 - ➤ Increases cannot exceed 10 percent of the size (length overall, gross tonnage, or net tonnage) of the permit's baseline vessel
- We are proposing to remove the current upgrading restrictions for shark LAP holders:
 - ➤ Alternative E1: No Action Do not remove current upgrading restrictions for shark limited access permit holders
 - Alternative E2: Remove current upgrading restrictions for shark limited access permit holders - Preferred Alternative



Timeline

- 1) Proposed rule published on Jan 20, 2015
- 2) Proposed rule public hearings in Feb and March 2015
- 3) Comment Period Ends April 3, 2015
- 4) Target effective date summer 2015



Amendment 6 Public Hearing Schedule

Venue	Date and Time	Location
Public Hearing	Feb. 17 – 5pm to 8 pm	St. Petersburg, FL
Public Hearing	Feb. 18 – 5pm to 8 pm	Melbourne, FL
Public Hearing	Feb. 23 – 5pm to 8 pm	Belle Chasse, LA
Public Hearing	Mar. 18 – 5pm to 8 pm	Manteo, NC
Conference call / Webinar	Mar. 25 – 2 pm to 4 pm	To participate in conference call, call: (877) 918-1344 Passcode: 7371832 To participate in webinar, RSVP at: https://noaaevents2.webex.com/noaaevents2/onstage/g.php?d=998580989&t=a , A confirmation email with webinar log-in information will be sent after RSVP is registered.



Request for Public Comments

Comment period closes on: April 3, 2015

Please submit comments to:

http://www.regulations.gov

Keyword - "NOAA-NMFS-2010-0188"

Comments can also be submitted via fax: 301-713-1917, Attn: Guy` DuBeck / LeAnn Hogan

Or Mail: NMFS SF1, 1315 East-West Highway, Silver Spring, MD 20910

Please identify comments with NOAA-NMFS-2010-0188

For more information go to: http://www.nmfs.noaa.gov/sfa/hms/

Additional Questions?

guy.dubeck@noaa.gov / leann.southward-hogan@noaa.gov or 301-427-8503



Additional Questions or Comments?

Please share them with us!

Karyl Brewster-Geisz, LeAnn Hogan, Guý DuBeck, Delisse Ortiz or Alexis Jackson

Atlantic Highly Migratory Species Management Division 301-427-8503



The following slides are for the Amendment 6 Public Hearing Presentation



Atlantic Highly Migratory Species Management

 Draft Amendment 6 to the 2006 Consolidated Highly Migratory Species Fishery Management Plan



Outline

- Introduction
- SEDAR 34 Stock Assessment
 - Atlantic sharpnose and bonnethead sharks
- Range of Alternatives
 - Permit stacking
 - Commercial shark retention limits
 - Regional and sub-regional quotas in Atlantic and Gulf of Mexico (GOM)
 - Commercial vessel upgrading restrictions
- > Timeline



Current Issues Facing the Atlantic Shark Fisheries

- Commercial landings that exceed the quotas
- Declining numbers of fishing permits since limited access was implemented
- Increasing complexity of regulations
- Derby fishing conditions due to small quotas and short seasons
- Increasing numbers of regulatory discards
- Declining market prices





Objectives

- Continuing to rebuild overfished shark stocks
- Preventing overfishing of shark stocks
- Increasing the efficiency in the Large Coastal Shark (LCS) and Small Coastal Shark (SCS) fisheries
- Maintaining or increasing equity across all shark fishermen and regions
- Promoting economic viability for the shark fishery participants
- Obtaining optimum yield from the LCS and SCS fisheries
- Maintaining or increasing management flexibility for the shark fisheries
- Decreasing dead discards of sharks



SEDAR 34 Stock Assessment: Small Coastal Sharks



Species	SEDAR 13 (2007)	SEDAR 34 (2013)
Bonnethead Shark	Not overfished and no overfishing occurring	Atlantic: Unknown
		Gulf of Mexico: Unknown
Atlantic Sharpnose Shark	Not overfished and no overfishing occurring	Atlantic: Not overfished and no overfishing occurring
		Gulf of Mexico: Not overfished and no overfishing occurring

Based on the results of SEDAR 34, NMFS is proposing SCS TACs and modifying the commercial non-blacknose SCS quotas



Alternative A - Permit Stacking

Alternative B - Commercial Shark Retention Limits

Atlantic and Gulf of Mexico Regional and Sub-Regional Quotas

Alternative C - Atlantic Regions, Quotas, and Linkages

Alternative D - Gulf Regions, Quotas, and Linkages

Handling Sub-Regional Annual Quota Adjustments



Alternative A - Permit Stacking

Objective and Rationale

- NMFS has received comments stating that increased trip limits would provide more efficiency and improve market conditions.
- ➤ If NMFS were to implement permit stacking, fishermen with multiple limited access permits could use them concurrently on one vessel, which would result in aggregated, and thus higher, trip limits.
- Permit stacking could provide additional opportunities and more efficient use of resources for fishermen with access to more than one permit.
- ➤ However, permit stacking could also result in quotas being harvested more quickly due to higher trip limits.



Alternative A - Permit Stacking

➤ <u>Alternative A1: No Action – Do not implement permit</u> <u>stacking – Preferred Alternative</u>

➤ Alternative A2: Implement permit stacking for directed limited access permit holders where 2 permits would allow the permit holder to harvest a maximum of 2 retention limits per trip

≥ 2 directed permits per



≥ 3 directed permits per 🤶



108



Alternative A - Permit Stacking

Alternative B - Commercial Shark Retention Limits

Atlantic and Gulf of Mexico Regional and Sub-Regional Quotas

Alternative C - Atlantic Regions, Quotas, and Linkages

Alternative D - Gulf Regions, Quotas, and Linkages

Handling Sub-Regional Annual Quota Adjustments



Alternative B - Commercial Shark Retention Limits

Objective and Rationale

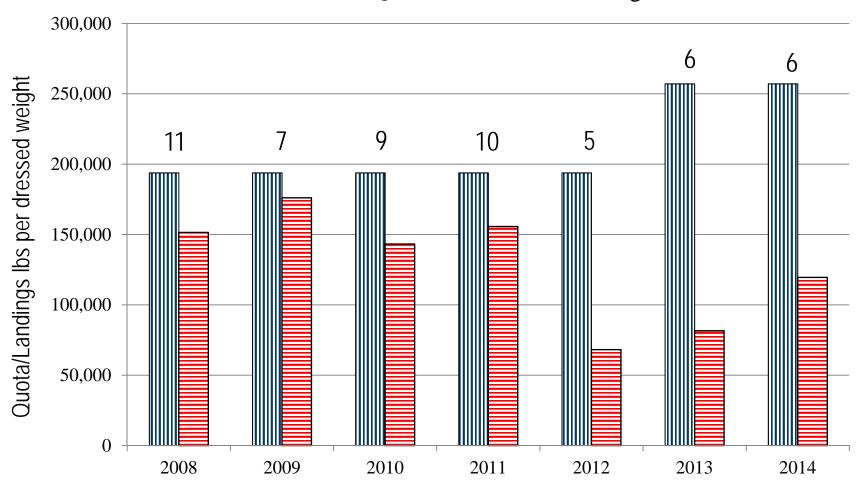
- Over the past few years, the shark research fishery has not been catching the full sandbar quota (on average only 64%, or 76,332 lb dw, of quota caught)
- In the predraft for Amendment 6, NMFS considered creating a commercial sandbar fishery
- NMFS received negative comments from HMS AP members on reestablishing a commercial sandbar shark quota due to the risk of re-opening a commercial fishery for sandbar sharks, targeting an overfished stock, and the potential linkage with dusky sharks
- NMFS also received comments requesting an increase in the commercial LCS retention limit as an alternative to permit stacking
- ➤ In Amendment 2, the current retention limit (36 LCS other than sandbar sharks per trip) was based in part on how many sandbar sharks would be discarded dead from the number of shark trips that were expected to interact with sandbar sharks



Atlantic Shark Research Fishery Landings

Numbers reflect the number of research vessels per year

■ Sandbar Quota ■ Sandbar Landings





Alternative B - Commercial Shark Retention Limits

Large Coastal Shark retention limit Sandbar shark research fishery quota B4: 108 LCS per trip → 36.2 mt dw (79,878 lb dw) B3: 72 LCS per trip **→ 63.0 mt dw** (138,937 lb dw) Preferred Alternative B2: 55 LCS per trip 75.7 mt dw (166,826 lb dw) B1: 36 LCS per trip 116.6 mt dw (257,056 lb dw) current trip limit

The Large Coastal Shark retention limit would be increased by utilizing an unused portion of the sandbar shark research fishery quota



Range of Alternatives

Alternative A - Permit Stacking

Alternative B - Commercial Shark Retention Limits

Atlantic and Gulf of Mexico Regional and Sub-Regional Quotas

Alternative C - Atlantic Regions, Quotas, and Linkages

Alternative D - Gulf Regions, Quotas, and Linkages

Handling Sub-Regional Annual Quota Adjustments

Alternative E - Modifying Commercial Vessel Upgrading Restrictions



Atlantic and Gulf of Mexico Regional and Sub-regional Quotas

Objective and Rationale

- ➤ Commenters have requested different shark season opening dates based on sub-regional differences in the shark fisheries.
- Comments raised on Predraft:
 - ➤ Sub-regional quotas could account for regional differences by allowing for different season opening dates.
 - ➤ There is a potential for unequal distribution of sub-regional quotas if historical landings are used.
 - ➤ The location of the split between the sub-regions would impact potential quotas.
 - > There needs to be flexibility to move quotas between sub-regions.
- ➤ Based on these comments, we considered a number of options in the Atlantic and Gulf of Mexico regions.



Range of Alternatives

Alternative A - Permit Stacking

Alternative B - Commercial Shark Retention Limits

Atlantic and Gulf of Mexico Regional and Sub-Regional Quotas

Alternative C - Atlantic Regions, Quotas, and Linkages

Alternative D - Gulf Regions, Quotas, and Linkages

Handling Sub-Regional Annual Quota Adjustments

Alternative E - Modifying Commercial Vessel Upgrading Restrictions



Alternative C - Atlantic Sub-regional Quotas and Quota Linkages

Establishing sub-regional quotas in the Atlantic region

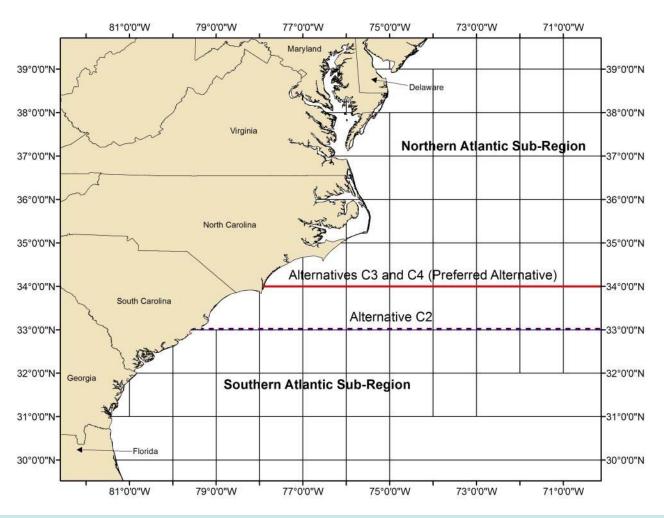
Modifying the quota linkages in the Atlantic sub-regions

Prohibiting the harvest of blacknose sharks in the Atlantic region or one of the Atlantic sub-regions



Alternative C - Atlantic Sub-Regions

Apportion the Atlantic commercial quotas for LCS and SCS along 33° 00'.
N. Lat. or <u>34 ° 00'N. Lat.</u> into northern and southern sub-regional quotas.





Alternative C – Atlantic Sub-regions

- > Alternative C1: No Action -
 - ➤ Do not implement sub-regional quotas in the Atlantic region
 - ➤ Do not adjust the non-blacknose SCS quota to reflect the results of the 2013 assessments for Atlantic sharpnose and bonnethead sharks
 - ➤ Do not adjust the quota linkages in the Atlantic region
 - ➤ Do not prohibit the harvest of blacknose sharks in the Atlantic region or any portion of the Atlantic region.



Sub-regional Quotas for Atlantic LCS

Alternative C2: Apportion the Atlantic regional commercial quotas for certain LCS* and SCS management groups along 33° 00′ N. Lat. (approximately at Myrtle Beach, South Carolina) into northern and southern sub-regional quotas.

Landings history: Agg LCS and Hammerhead – 2008-2013

Management	Sub-region	Total Landings	Percentage	2014 Quota	New Sub-Regional Quotas	
Group	Sub-region	(lb dw) of Landings	(lb dw)	lb dw	mt dw	
Aggregated LCS	Northern Atlantic	500,647	24.5	372,552	91,275	41.4
	Southern Atlantic	1,539,943	75.5		281,277	127.5
Hammerhead	Northern Atlantic	64,661	34.1	59,736	20,370	9.2
Shark	Southern Atlantic	124,786	65.9		39,366	17.9

^{*}Certain LCS refers to the aggregated LCS and hammerhead shark management groups



Sub-regional Quotas for Atlantic LCS

Alternative C3: Apportion the Atlantic regional commercial quotas for certain LCS* and SCS along 34° 00′ N. Lat. (approximately at Wilmington, North Carolina) into northern and southern sub-regional quotas.

Landings history: Agg LCS and Hammerhead – 2008-2013

Management	Sub-region	Total Landings	Percentage	2014 Quota	New Sub-Regional Quotas	
Group	Sub-region	(lb dw)	of Landings	(lb dw)	lb dw	mt dw
Aggregated LCS	Northern Atlantic	402,858	19.7	372,552	73,393	33.3
	Southern Atlantic	1,637,724	80.3		299,159	135.6
Hammerhead	Northern Atlantic	64,661	34.1	59,736	20,370	9.2
Shark	Southern Atlantic	124,786	65.9		39,366	17.9

^{*}Certain LCS refers to the aggregated LCS and hammerhead shark management groups



Alternative C4: Apportion the Atlantic regional commercial quotas for certain LCS* and SCS management groups along 34° 00′ N. Lat. (approximately at Wilmington, North Carolina) into northern and southern sub-regional quotas and maintain SCS quota linkages in the southern sub-region of the Atlantic region; remove the SCS quota linkages in the northern sub-region of the Atlantic region and prohibit the harvest and landings of blacknose sharks in the North Atlantic region – Preferred Alternative

Landings history: Agg LCS and Hammerhead – 2008-2013

Management Group	Region	Total Landings	Percentage of Quota	New Sub-Regional Quotas		Quota Linkages
		(lb dw)		lb dw	mt dw	Limagoo
Aggregated	Northern Atlantic	402,858	19.7	73,393	33.3	Maintain
LCS	Southern Atlantic	1,637,724	80.3	299,159	135.6	Maintain
Hammerhead Shark Northern Atlantic Southern Atlantic		64,661	34.1	20,370	9.2	Maintain
		124,786	65.9	39,366	17.9	Maintain

^{*}Certain LCS refers to the aggregated LCS and hammerhead shark management groups



Sub-regional Quotas for Atlantic SCS

Alternative C2: Apportion the Atlantic regional commercial quotas for certain LCS and SCS* management groups along 33° 00′ N. Lat. (approximately at Myrtle Beach, South Carolina) into northern and southern sub-regional quotas.

Landings history: Non-Blacknose and Blacknose – 2011-2012

Management	Sub-region	Total Landings	Percentage	2014 Quota	New Sub-Regional Quotas	
Group	Sub-region	(lb dw) of Landings	(lb dw)	lb dw	mt dw	
Non- Blacknose	Northern Atlantic	211,777	32.2	Depends on Alternatives C5, C6 and C7		
SCS	Southern Atlantic	1,539,943	67.8			
Blacknose	Northern Atlantic	2,866	4.5	20 / 20	1,739	0.8
SCS	Southern Atlantic	60,189	95.5	38,638	36,638	16.7

^{*}Certain SCS refers to the non-blacknose SCS and blacknose shark management groups



Sub-regional Quotas for Atlantic SCS

Alternative C3: Apportion the Atlantic regional commercial quotas for certain LCS and SCS* along 34° 00′ N. Lat. (approximately at Wilmington, North Carolina) into northern and southern sub-regional quotas.

Landings history: Non-Blacknose and Blacknose – 2011-2012

Management	Sub-region	Total Landings	Percentage	2014 Quota (lb dw)	New Sub-Regional Quotas	
Group	Sub-region	(lb dw)	of Landings		lb dw	mt dw
Non- Blacknose	Northern Atlantic	199,058	30.3	Depends on Alternatives C5, C6 and C7		
SCS	Southern Atlantic	458,236	69.7			
Blacknose	Northern Atlantic	2,866	4.5	20 / 20	1,739	0.8
Shark	Southern Atlantic	60,189	95.5	38,638	36,638	16.7

^{*}Certain SCS refers to the non-blacknose SCS and blacknose shark management groups



Alternative C4: Apportion the Atlantic regional commercial quotas for certain LCS and SCS*

management groups along 34° 00′ N. Lat. (approximately at Wilmington, North Carolina) into northern and southern sub-regional quotas and maintain SCS quota linkages in the southern sub-region of the Atlantic region; remove the SCS quota linkages in the northern sub-region of the Atlantic region and prohibit the harvest and landings of blacknose sharks in the North Atlantic region – Preferred Alternative

Landings history: Non-Blacknose and Blacknose – 2011-2012

Management Sub-region		Total Landings	3.		New Sub-Regional Quotas		
Group	3	(lb dw)	Landings	lb dw	mt dw	Linkages	
Non-	Northern Atlantic	199,058	30.3	Depends on Alternatives C5, C6 and C7		Remove+	
Blacknose - SCS	Southern Atlantic	458,236	69.7			Maintain	
Blacknose	Northern Atlantic	2,866	4.5	0 0		Remove+	
Shark	Southern Atlantic	60,189	95.5	36,638	16.7	Maintain	

^{*} Certain SCS refers to the non-blacknose SCS and blacknose shark management groups

⁺ We are proposing to remove quota linkages, and prohibit harvest and landings of blacknose sharks in northern region due to small blacknose quota



Atlantic SCS TAC and non-blacknose SCS Quotas

- Current Atlantic non-blacknose SCS base quota = 176.1 mt dw (388,22 lb dw)
- ➤ We are proposing the following TAC and commercial quota options, based on the 2013 assessment results:

Alternative C5: TAC = 353.2 mt dw

Decrease current commercial base quota to 128 mt dw

(282,238 lb dw)

Alternative C6: TAC = 401.3 mt dw

Preferred Alternative commercial base quota of 176.1 mt dw (388,222 lb dw)

Alternative C7: TAC = 489.3 mt dw ← → Increase the current commercial base quota to <u>264.1 mt dw</u> (582,333 lb dw)



Atlantic Non-Blacknose SCS Quotas

Alternative C5 – TAC = 353.2 mt dw, decrease commercial quota to 128 mt dw

Boundary Region		Total Landings (lb dw)	Percentage of Quota	Potential Sub-Regional Quotas		Potential Quota
		(ID GW)		lb dw	mt dw	Linkage
Northern 34° 00' N. Atlantic		199,058	30.3	85,518	38.8	Remove+
Lat.	Southern Atlantic	458,236	69.7	196,720	89.2	Maintain

⁺ We are proposing to remove quota linkages, and prohibit harvest and landings of blacknose sharks in northern region due to small blacknose quota



Atlantic Non-Blacknose SCS Quotas

<u> Alternative C6 (Preferred Alternative) –</u> TAC = 401.3 mt dw and maintain commercial base quota of 176.1 mt dw</u>

Boundary	Region	Total Landings	Percentage of Quota	Sub-R	ential Regional Iotas	Potential Quota
		(lb dw)		lb dw	mt dw	Linkage
	Northern Atlantic	199,058	30.3	117,631	53.4	Remove+
Lat.	Southern Atlantic	458,236	69.7	270,591	122.7	Maintain

⁺ We are proposing to remove quota linkages, and prohibit harvest and landings of blacknose sharks in northern region due to small blacknose quota



Atlantic Non-Blacknose SCS Quotas

Alternative C7 –

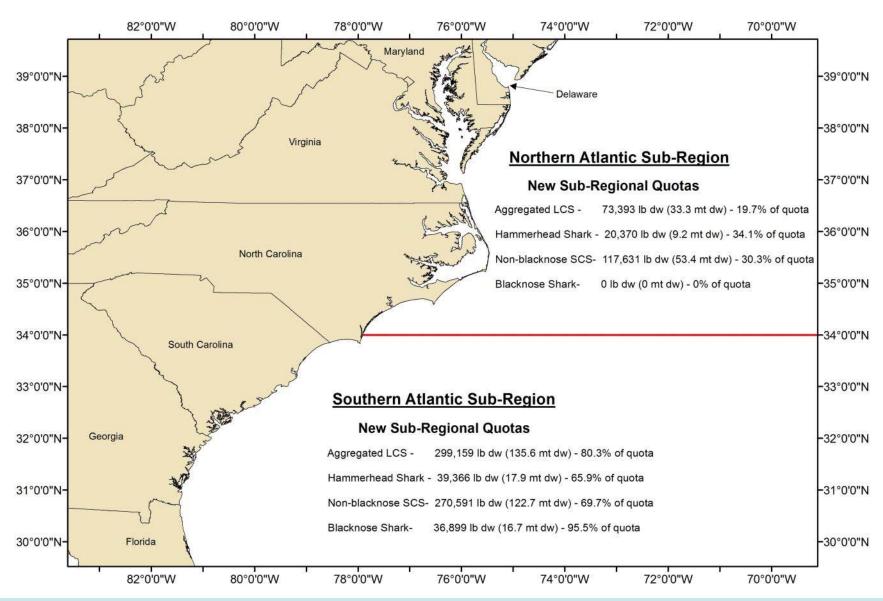
TAC = 489.3 mt dw and increase commercial quota to 264.1 mt dw

Boundary Region		Total Landings	Percentage of Quota	Sub-R	ential Regional Iotas	Potential Quota
		(lb dw)		lb dw	mt dw	Linkage
Northern Atlantic	199,058	30.3	176,447	80.0	Remove+	
Lat.	Southern Atlantic	458,236	69.7	405,886	184.1	Maintain

⁺ We are proposing to remove quota linkages, and prohibit harvest and landings of blacknose sharks in northern region due to small blacknose quota



Proposed Atlantic Regional and Sub-Regional Quotas





Range of Alternatives

Alternative A - Permit Stacking

Alternative B - Commercial Shark Retention Limits

Atlantic and Gulf of Mexico Regional and Sub-Regional Quotas

Alternative C - Atlantic Regions, Quotas, and Linkages

<u>Alternative D – Gulf Regions, Quotas, and Linkages</u>

Handling Sub-Regional Annual Quota Adjustments

Alternative E - Modifying Commercial Vessel Upgrading Restrictions



Alternative D - GOM Regional and Subregional Quotas and Linkages

Implementing sub-regional quotas in the GOM region

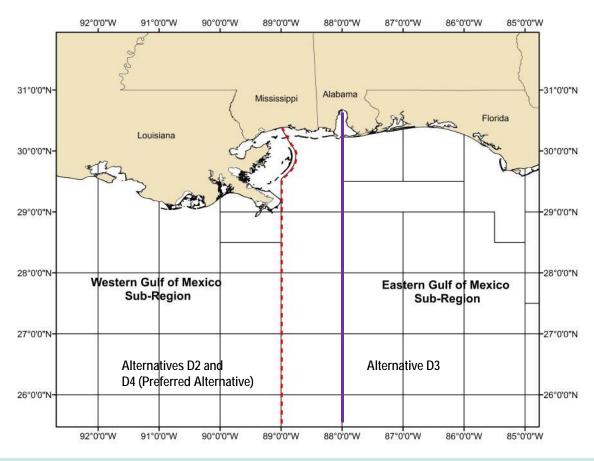
Adjusting the quota linkages in the GOM region

Prohibiting the harvest of hammerhead sharks in the Gulf of Mexico region or one of the Gulf of Mexico sub-regions



Alternative D - GOM Sub-Regions

Apportion the Gulf of Mexico commercial quotas for aggregated LCS, blacktip, and hammerhead sharks along 88° 00' W Long. or 89° 00' W Long. into western and eastern sub-regional quotas; not looking at sub-regions for SCS fisheries





Alternative D – Gulf of Mexico Sub-regions

- > Alternative D1: No Action -
 - ➤ Do not implement sub-regional quotas in the Gulf of Mexico region
 - ➤ Do not adjust the non-blacknose SCS quota to reflect the results of the 2013 assessments for Atlantic sharpnose and bonnethead sharks
 - > Do not adjust the quota linkages in the Gulf of Mexico region
 - ➤ Do not prohibit the harvest of hammerhead sharks in the Gulf of Mexico region or any portion of the Gulf of Mexico region.



Sub-regional Quotas for Gulf of Mexico LCS

Alternative D2: Apportion the Gulf of Mexico regional quotas for aggregated LCS, blacktip, and hammerhead sharks along 89° 00′ W Longitude into western and eastern sub-regional quotas

Landings history: Blacktip, Agg LCS and Hammerhead – 2008-2013

Management	Sub-region	Total Landings	Percentage	2014 Quota	New Sub-Reg	jional Quotas
Group	Sub-region	(lb dw)	Landings	(lb dw)	lb dw	mt dw
Blacktip	Eastern Gulf	1,257,104	34.3	604,626	207,387	94.1
Shark	Western Gulf	2,409,960	65.7		397,239	180.2
Aggregated	Eastern Gulf	1,537,298	57.5	333,828	191,951	87.0
LCS	Western Gulf	1,133,965	42.5		141,877	64.2
Hammerhead Shark	Eastern Gulf	286,634	99.4	55,722	55,388	25.2
	Western Gulf	1,740	0.6		334	0.1



Sub-regional Quotas for Gulf of Mexico LCS

Alternative D3: Apportion the Gulf of Mexico regional commercial quotas for aggregated LCS, blacktip, and hammerhead sharks into western and eastern sub-regional quotas along 88° 00′ W Longitude

Landings history: Blacktip, Agg LCS and Hammerhead – 2008-2013

Management	Sub-region	Total Landings	Percentage	2014 Quota	New Sub-Reg	New Sub-Regional Quotas	
Group	Sub-region	(lb dw)	Landings	(lb dw)	lb dw	mt dw	
Blacktip	Eastern Gulf	1,144,115	31.2	604,626	188,643	85.6	
Shark	Shark Western Gulf 2,522,949 68.8	004,020	415,983	188.7			
Aggregated	Eastern Gulf	1,419,926	53.2	333,828	177,596	80.4	
LCS	Western Gulf	1,251,336	46.8		156,232	70.8	
Hammerhead Shark	Eastern Gulf	286,634	99.4	55,722	55,388	25.2	
	Western Gulf	1,740	0.6		334	0.1	



Alternative D4: Apportion the Gulf of Mexico regional commercial quotas for aggregated LCS, blacktip, and hammerhead sharks along 89° 00′ W Longitude into western and eastern sub-regional quotas and maintain the LCS quota linkages for aggregated LCS and hammerhead sharks in the eastern sub-region of the Gulf of Mexico region; remove the linkage in the western sub-region of the Gulf of Mexico region and prohibit the harvest and landing of hammerhead sharks in that sub-region – Preferred Alternative


Landings history: Blacktip, Agg LCS and Hammerhead – 2008-2013

Management Group	Region	Total Landings (lb dw)	Percentage of Quota	l Sub-Regi	Quota Linkages	
Огоцр		(iii diii)	Qu ota	lb dw	mt dw	Linkagoo
Diagletin Charle	Eastern Gulf	1,257,104	34.3	207,387	94.1	N/A
Blacktip Shark W	Western Gulf	2,409,960	65.7	397,239	180.2	N/A
Aggregated	Eastern Gulf	1,537,298	57.5	191,951	87.0	Maintain
LCS	Western Gulf	1,133,965	42.5	141,877	64.2	Remove*
Hammerhead Shark	Eastern Gulf	286,634	99.4	55,388	25.2	Maintain
	Western Gulf	1,740	0.6	0	0	Remove*

^{*} Prohibit harvest and landings of hammerhead sharks within sub-region due to the small hammerhead shark quota



Proposed Gulf of Mexico Regional and Sub-Regional Quotas





GOM SCS TAC and Non-Blacknose SCS Quotas

- Current GOM non-blacknose SCS base quota = 45.5 mt dw (100,317 lb dw)
- ➤ We are proposing the following TAC and commercial quota options, based on the 2013 assessment results:

Alternative D5: TAC = 931.9 mt dw ←→→ Maintain the current commercial base quota of 45.5 mt dw (100,317 lb dw)

Alternative D6: TAC = 954.7 mt dw
Preferred Alternative commercial base quota to the 2014 adjusted annual quota of 68.3 mt dw (150,476 lb dw)

Alternative D7: TAC = 1,064.9 mt dw ←→Increase the current commercial base quota to 178.5 mt dw (393,566 lb dw)

> This TAC/Quota would be for the entire GOM, not split by sub-regions



Range of Alternatives

Alternative A - Permit Stacking

Alternative B - Commercial Shark Retention Limits

Atlantic and Gulf of Mexico Regional and Sub-Regional Quotas

Alternative C - Atlantic Regions, Quotas, and Linkages

Alternative D - Gulf Regions, Quotas, and Linkages

Handling Sub-Regional Annual Quota Adjustments

Alternative E - Modifying Commercial Vessel Upgrading Restrictions



Example of Regional and Sub-Regional Quota Adjustment Scenarios

Baseline Quota = 100 mt dw

- -Sub-Region A quota (50% of baseline) = 50 mt dw
- -Sub-Region B quota (50% of baseline) = 50 mt dw

Scenario 1: Overall underharvest

- -Sub-Region A Landings = 30 mt dw
- -Sub-Region B Landings = 40 mt dw
- -Overall Landings = 70 mt dw

Overfished, overfishing, unknown stocks

Following year adjusted quota = 100 mt dw

- -Sub-Region A quota (50%) = 50 mt dw
- -Sub-Region B quota (50%) = 50 mt dw

No overfished and no overfishing stocks

Following year adjusted quota = 130 mt dw

- -Sub-Region A quota (50%) = 65 mt dw
- -Sub-Region B quota (50%) = 65 mt dw

Scenario 2A: Overharvest by **BOTH** sub-regions

- -Sub-Region A Landings = 60 mt dw
- -Sub-Region B Landings = 60 mt dw
- -Overall Landings = 120 mt dw
- -Overharvest = 20 mt dw (split per baseline split)

Following year adjusted quota = 80 mt dw

- -Sub-Region A quota (50%) = 40 mt dw
- -Sub-Region B quota (50%) = 40 mt dw

Scenario 2B: Overharvest by ONE sub-region

- -Sub-Region A Landings = 45 mt dw
- -Sub-Region B Landings = 75 mt dw
- -Overall Landings = 120 mt dw
- -Overharvest = 20 mt dw (counted against sub-region that overharvested)

Following year adjusted quota = 80 mt dw

- -Sub-Region A quota = 50 mt dw
- -Sub-Region B quota = 30 mt dw



Range of Alternatives

Alternative A - Permit Stacking

Alternative B - Commercial Shark Retention Limits

Atlantic and Gulf of Mexico Regional and Sub-Regional Quotas

Alternative C - Atlantic Regions, Quotas, and Linkages

Alternative D - Gulf Regions, Quotas, and Linkages

Handling Sub-Regional Annual Quota Adjustments

Alternative E - Modifying Commercial Vessel Upgrading Restrictions



Alternative E - Commercial Vessel Upgrading Restrictions

- ➤ The current upgrading restrictions for shark limited access permits (LAP) are:
 - ➤ Increases cannot exceed 20 percent of the horsepower of the permit's baseline vessel
 - ➤ Increases cannot exceed 10 percent of the size (length overall, gross tonnage, and net tonnage) of the permit's baseline vessel
- We are proposing to remove the current upgrading restrictions for shark LAP holders:
 - Alternative E1: No Action Do not remove current upgrading restrictions for shark limited access permit holders
 - Alternative E2: Remove current upgrading restrictions for shark limited access permit holders - Preferred Alternative



Timeline

- 1) Proposed rule published on Jan 20, 2015
- 2) Proposed rule public hearings in Feb and March 2015
- 3) Comment Period Ends April 3, 2015
- 4) Target effective date summer 2015



Amendment 6 Public Hearing Schedule

Venue	Date and Time	Location
Public Hearing	Feb. 17 – 5pm to 8 pm	St. Petersburg, FL
Public Hearing	Feb. 18 – 5pm to 8 pm	Melbourne, FL
Public Hearing	Feb. 23 – 5pm to 8 pm	Belle Chasse, LA
Public Hearing	Mar. 18 – 5pm to 8 pm	Manteo, NC
Conference call / Webinar	Mar. 25 – 2 pm to 4 pm	To participate in conference call, call: (877) 918-1344 Passcode: 7371832 To participate in webinar, RSVP at: https://noaaevents2.webex.com/noaaevents2/onstage/g.php?d=998580989&t=a , A confirmation email with webinar log-in information will be sent after RSVP is registered.



Request for Public Comments

Comment period closes on: April 3, 2015

Please submit comments to:

http://www.regulations.gov

Keyword - "NOAA-NMFS-2010-0188"

Comments can also be submitted via fax: 301-713-1917, Attn: Guy` DuBeck / LeAnn Hogan

Or Mail: NMFS SF1, 1315 East-West Highway, Silver Spring, MD 20910

Please identify comments with NOAA-NMFS-2010-0188

For more information go to: http://www.nmfs.noaa.gov/sfa/hms/

Additional Questions?

guy.dubeck@noaa.gov / leann.southward-hogan@noaa.gov or 301-427-8503



Additional Questions or Comments?

Please share them with us!

Karyl Brewster-Geisz, LeAnn Hogan, Guý DuBeck, Delisse Ortiz or Alexis Jackson

Atlantic Highly Migratory Species Management Division 301-427-8503

